
Lake Huron's Nearshore Assessment: Informing Local Action





Stressors in the Maitland Watershed

- Nuisance & harmful algae
- Coastal processes



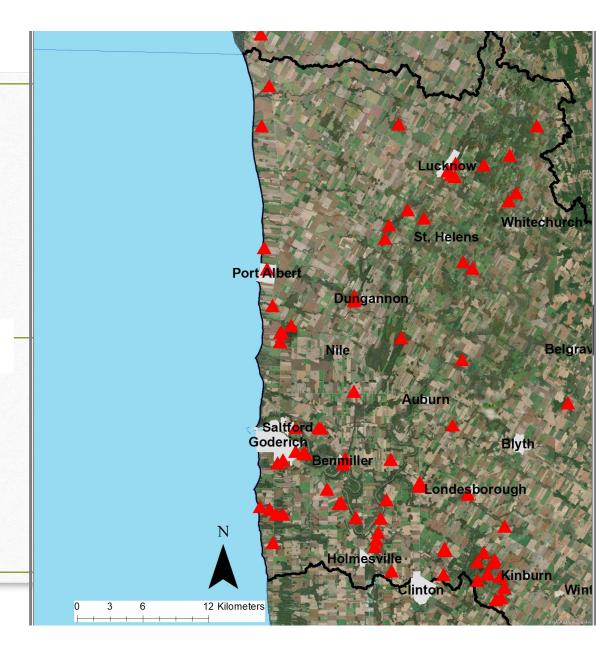
Impact of Barriers

Flooding & erosion

Water quality

Habitat quality

Barriers in the Maitland Watershed



Project Process



STEP 1:
SITE
SELECTION



STEP 2: LANDOWNER OBJECTIVES



STEP 3: CONCEPTUAL DESIGN




STEP 4: ENGINEERED DESIGN



STEP 5: PERMITS



STEP 6: CONSTRUCTION & PLANTING

















Outreach

Community Plantings







MAITLAND CONSERVATION STEWARDSHIP

LAND TO LAKE HURON: **ECOSYSTEM IMPROVEMENTS**

SPRING WORKSHOP

April 15, 2023 10 - NOON

For more information, please contact: Shannon Millar, **Restoration Lead** smillar@mvca.on.ca 519-335-3557 ext. 233

Register at: mvca-landtolake-workshop.eventbrite.ca







This project was undertaken with the financial support of: Ce projet a été réalisé avec l'appui financier de :



Environment and Climate Change Canada

Environnement et Changement climatique Canada



Thank You!



Shannon Millar

Restoration Lead

519-335-3557 ext. 233

smillar@mvca.on.ca

This project was undertaken with the financial support of: Ce projet a été réalisé avec l'appui financier de :



Environment and Climate Change Canada Environnement et Changement climatique Canada



